

SOMA CAC Meeting

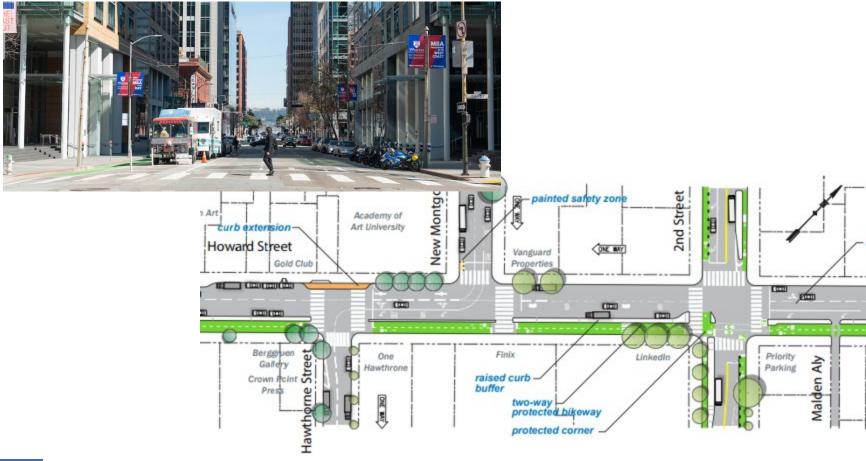
September 2024

Projects in Design



Transbay Howard Streetscape Project

Project Description: Installation of new bulbouts, curb ramps, traffic signals, streetlights, protected 2-way cycle, landscaping and streetscape elements along Howard between the Embarcadero and 4th Streets.



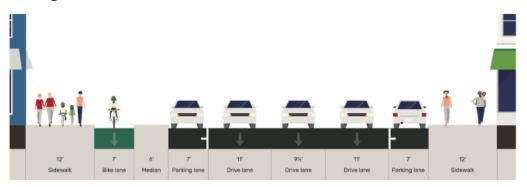


Howard Streetscape Project

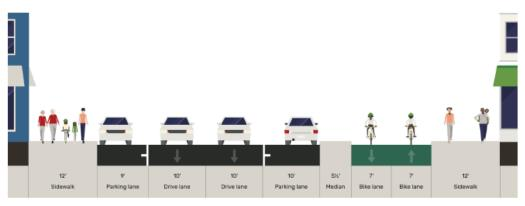
Project Description: two-way cycle tracks, bulbouts, medians, traffic signal and streetlight upgrades, landscaping, utility upgrades and installation of various streetscape elements along Howard Street


between 4th and 11th Streets.

Existing



Proposed

















Project Status: Anticipated Advertisement Fall 2025

Projects in Construction




Safer Taylor Project

Project Description: This project is a Vision Zero priority that includes roadway, sidewalk widening, traffic signals, street lighting, water work, sewer work, landscaping and site furniture. Project limits are Taylor Street between Turk and Ellis streets, and the intersection of Taylor Street and Geary Boulevard.



Project Status: Construction underway. Substantial Completion Winter 2025.





6th St Pedestrian Safety Project (Market to Harrison)

Project Description: This project is a Vision Zero priority that includes widened sidewalks, new traffic signals and crossings, traffic lane reductions, street lighting, sewer work, water work, landscaping, decorative crosswalks, bronze interpretive plaques, and streetscape improvements. Project limits are along 6th Street, Market Street to Harrison Street





Project Status: Construction underway. Substantial Completion Winter 2025.


6th St Pedestrian Safety Project (Market to Harrison)



New sidewalk extension 6th and Market



New Paving at 6th and Mission





New decorative crosswalks at various locations



Folsom Streetscape Project

Project Description: Project stretches from 2nd to 11th Streets along Folsom Street. Improvements will include two-way cycle tracks, bulbouts, traffic signal and streetlight upgrades, landscaping, boarding islands, utility upgrades and installation of various streetscape elements.





Minna Natoma Streetscape Project


VICINITY MAP:



Project Description: Create a safe, unique, and artistic pedestrian connection between the Salesforce Transit Center and Yerba Buena Gardens. Install pavement murals, decorative crosswalks, and street furniture, as well as widened sidewalks, traffic signals, and new roadway.









Project Status: Advertised May 2024, Construction Start Winter 2025

Maintenance Responsibility: Yerba Buena CBD, East Cut CBD

Active Beale Streetscape Project, Phase 1

Project Description: Installation of new bulbouts, curb ramps, traffic signals, streetlights and 2-way cycle track median along Beale between Market and Howard Streets.

Market to Natoma streets






Project Status: Anticipated Advertisement Fall 2024

Main Streetscape Project, Phase 1

Project Description: Installation of new bulbouts, curb ramps, traffic signals, streetlights and protected 2-way cycle track along Main between Market and Howard Streets.





Conceptual section of Main Street near Tehama Street looking North showing Living Street sidewalk on West side, cycle track, and loading zone.



Project Status: Anticipated Advertise Fall 2024

SOMA BUF Nursery Project + Dogbark

Project Description: Transform Caltrans lot into the headquarters for street tree planting in San Francisco. Install solar powered office containers, outdoor gathering spaces, landscaping and irrigation.





Project Status: Nursery Completed. Dogbark in design.





Thank you!



